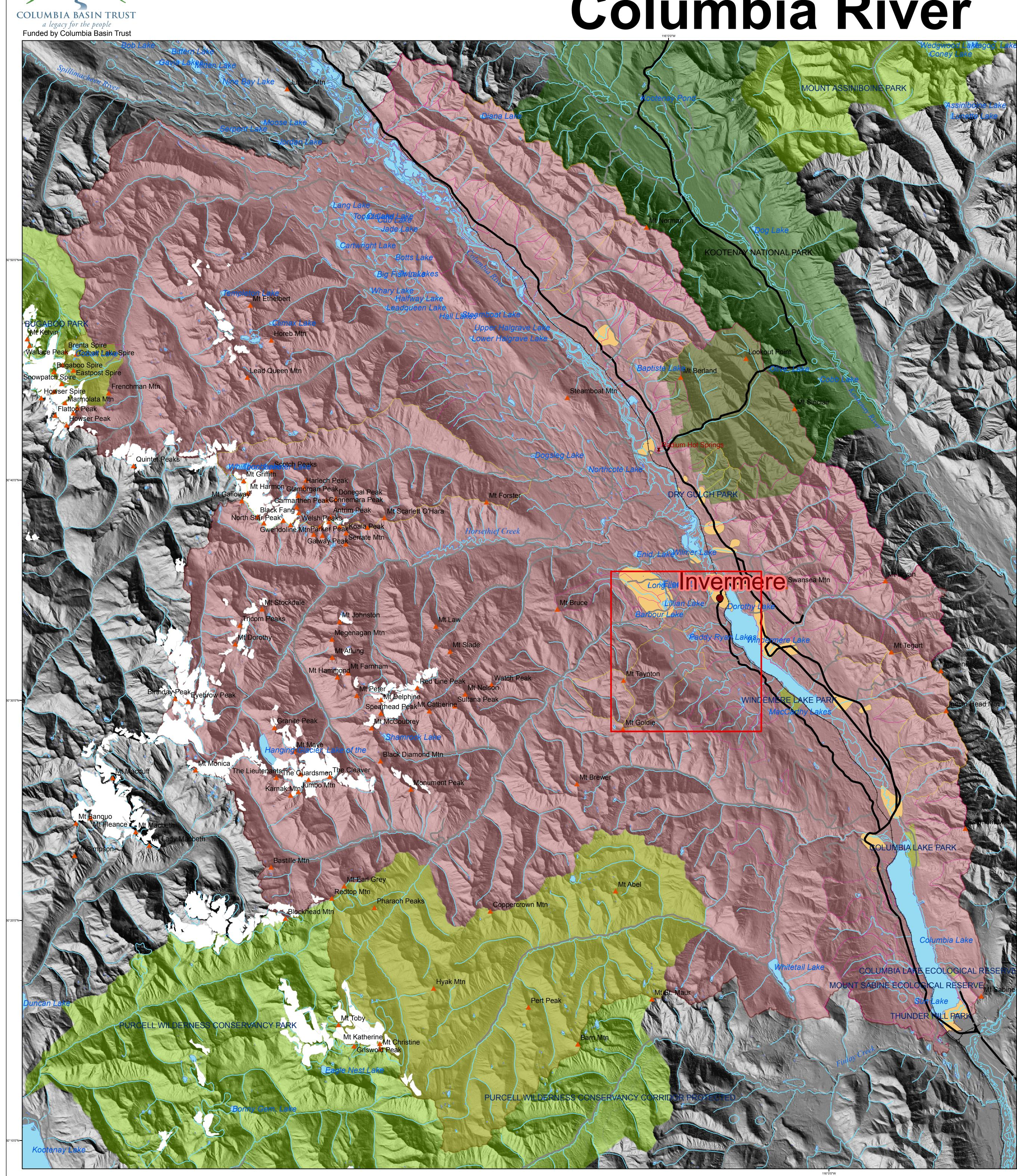
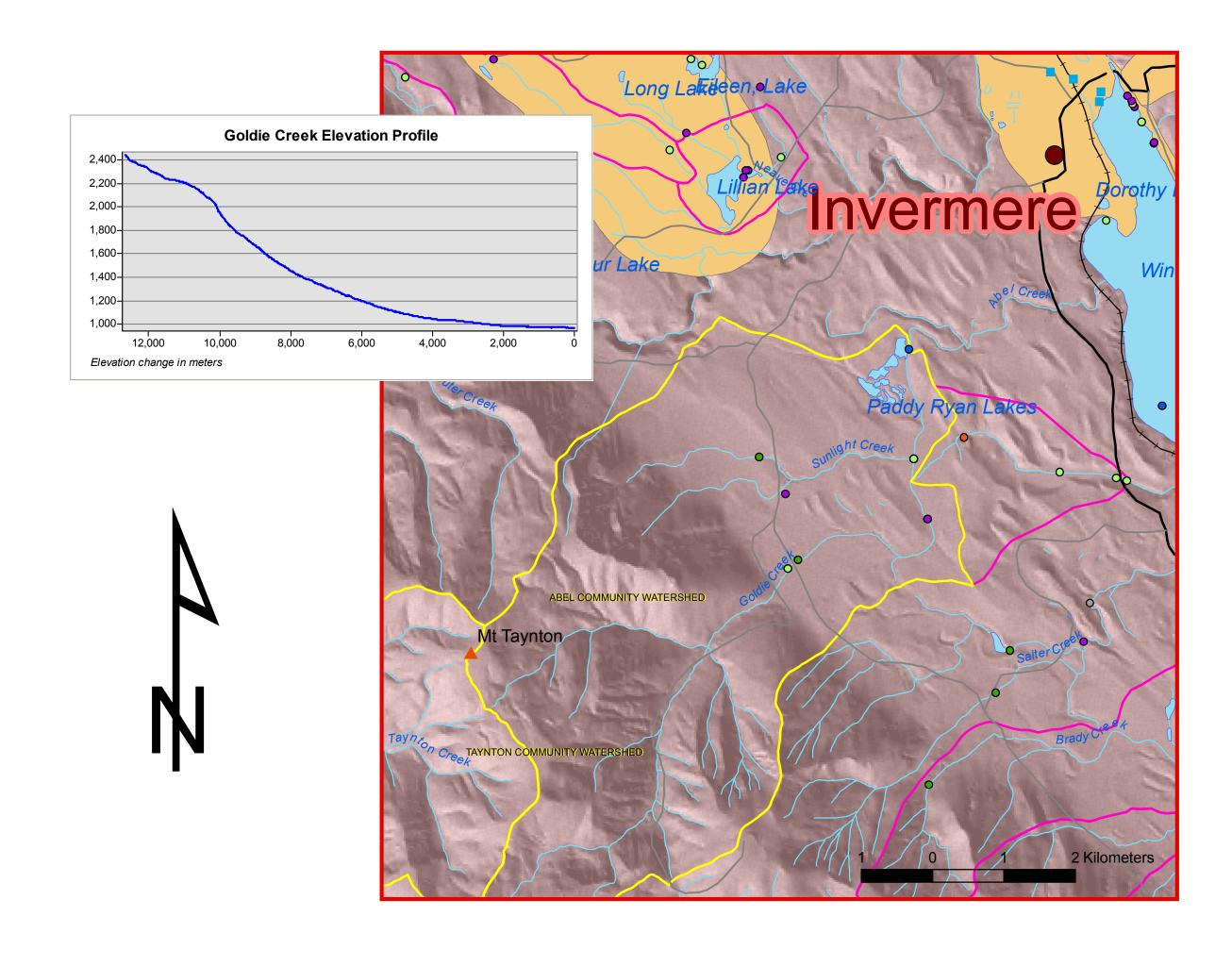


## Columbia River



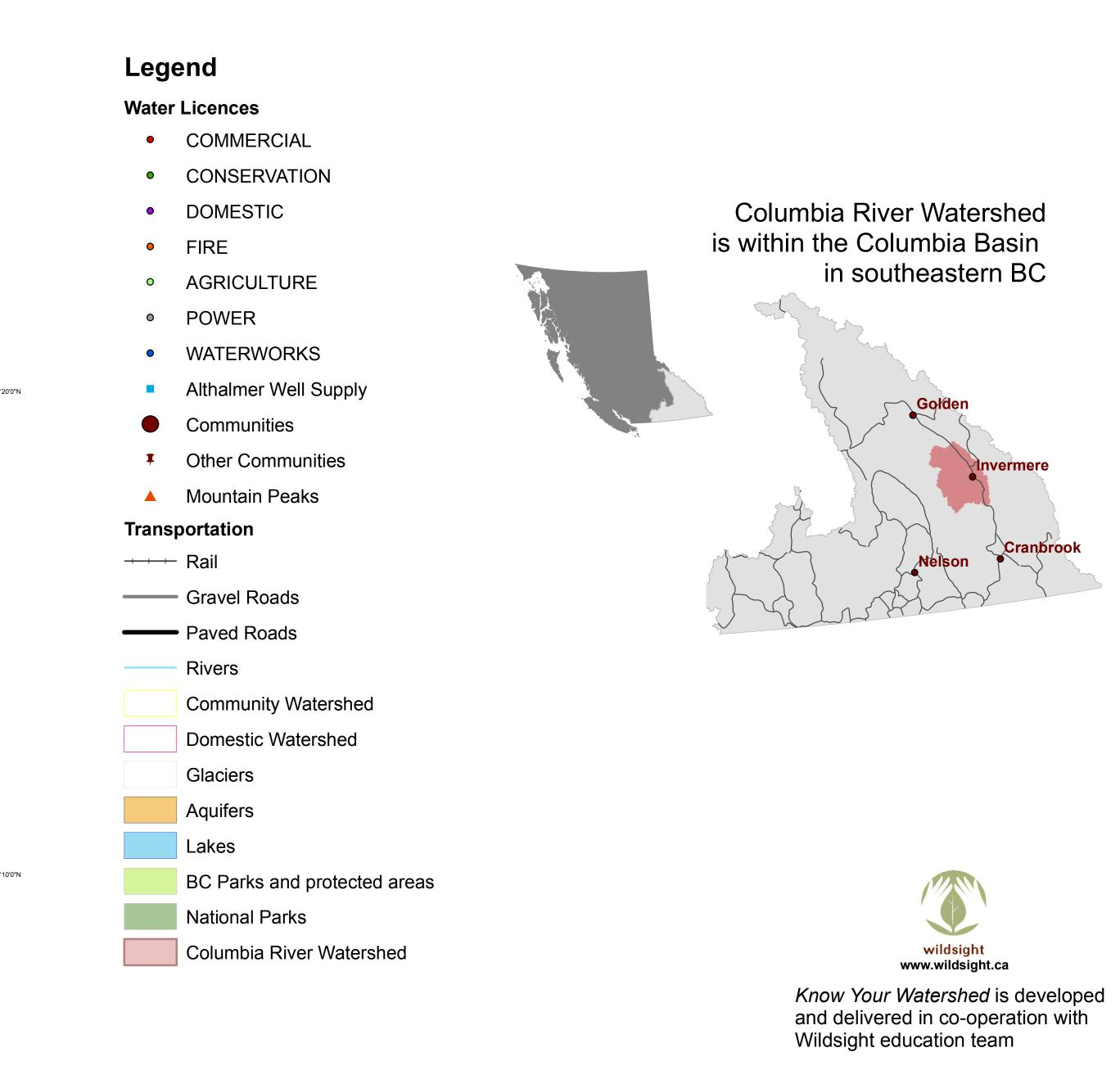




A watershed is an area of land in which all rain, melted snow and ice, and small tributaries drain into a common body of water such as a creek, river or lake.

For example, the Columbia Basin, or watershed, is the large land base where all the water that falls as precipitation will eventually drain from, through a system of lakes, rivers, streams, reservoirs and glaciers, into the Columbia River. This water will eventually flow into the Pacific Ocean.

Columbia River Watershed contains all the land, rivers and streams that drain into the Columbia River.



NAD 1983 Albers

15

Kilometers

1:120,000

Map developed by Cris Gray Selkirk Geospatial Research Centre 31 July 2010

