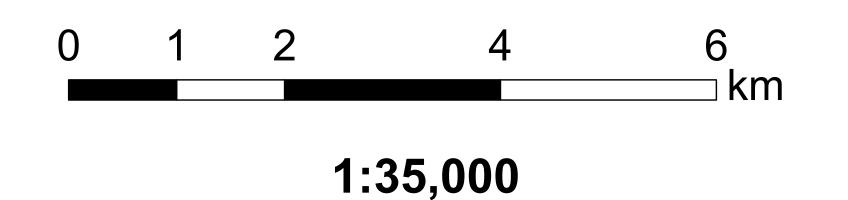

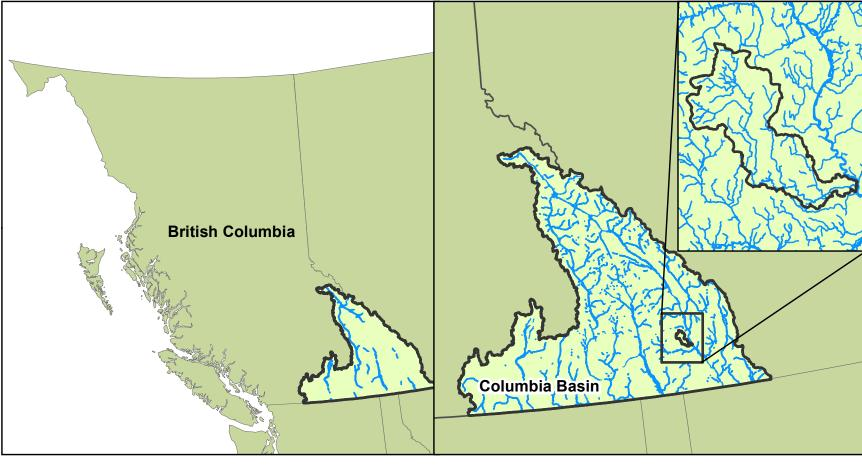
MainstreamS

Legend Peaks CS Watershed Boundary S Waterbodies 🧭 Wetlands Creeks **~~~** Definite/Indefinite ---- Intermittent Inferred Flow **Conservation Areas** Nature Conservancy of Canada, Ducks Unlimited, The Nature Trust of British Columbia **Designated Wildlife Habitat Areas** American Badger *Taxidea taxus jeffersonii* **Designated Ungulate Winter Range** Managed Forest - Dry (elk, bighorn sheep, mule deer, white-tailed deer) Managed Forest - Mesic (elk, mule deer) Managed Forest - Moist (moose) Managed Forest - Transition (moose, elk, mule deer, white-tailed deer)

- Managed Forest Wet (moose)
- Open Forest (elk, bighorn sheep, mule deer, whitetailed deer, mountain goat)
- Open Range (elk, bighorn sheep, mule deer, whitetailed deer, mountain goat)
- Ko Harvest (Mountain Caribou)



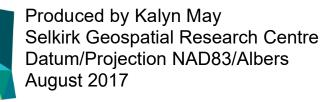




Prepared for Mainstreams Environmental Society with support and funding from:



Mather Creek water quality monitoring data and reports: cbwq.ca/



Data Sources: BC Freshwater Atlas - Watersheds, Creeks DataBC - Ungulate Winter Range, Wildlife Habitat Areas, Conservation Areas

Mather Creek Watershed: Wildlife

